



04 December 2024

PRELIMINARY SATELLITE-DERIVED FLOOD IMPACT ASSESSMENT

Jaffna District, Northen Province, Sri Lanka

Status: Floods observed

 $\stackrel{\scriptstyle <}{_{\star}} \equiv$ Further action(s): Continue monitoring



SRI LANKA

Analysis extent-Jaffna District,

NORTHERN

NORTH CENTRAL

NORTH WESTERN EASTERN

CENTRAL

WESTERN UVA

SOUTHERN

AOI 1 : VAARIVALAVU VILLAGE, JAFFNA DISTRICT, NORTHERN PROVINCE

Image center: 79°51'53"E 9°44'7"N



Flooded agricultural area



GeoEye-1 / 27 May 2022

Pléiades / 3 December 2024

AOI 2 : JAFFNA DISTRICT, NORTHERN PROVINCE

Flooded structures





GeoEye-1/ 27 May 2022


Pléiades / 3 December 2024

AOI 3 : JAFFNA CITY, JAFFNA DISTRICT, NORTHERN PROVINCE

No major flood observed







WorldView-2/24 January 2024

Pléiades / 3 December 2024

AOI 4 : COLUMBUTHURAI VILLAGE, JAFFNA DISTRICT, NORTHERN PROVINCE

Image center: 80°3'4"E 9°39'14"N



Flooded agricultural area and structures



WorldView-2/24 January 2024

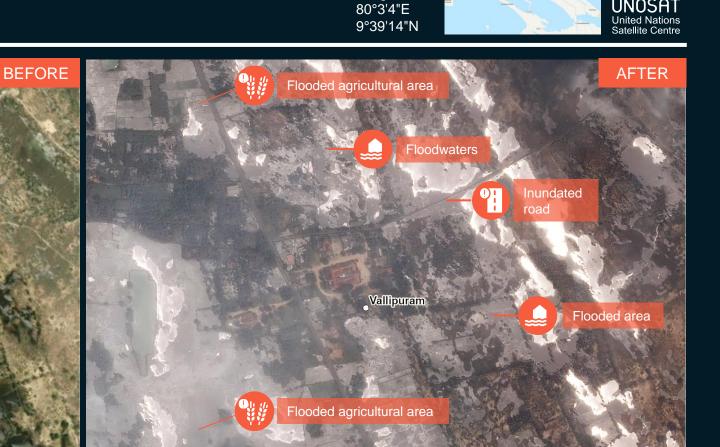
Pléiades / 3 December 2024

AOI 5 : VALLIPURAM VILLAGE, JAFFNA, NORTHERN PROVINCE

Vallipuram

Flooded agricultural area and structures





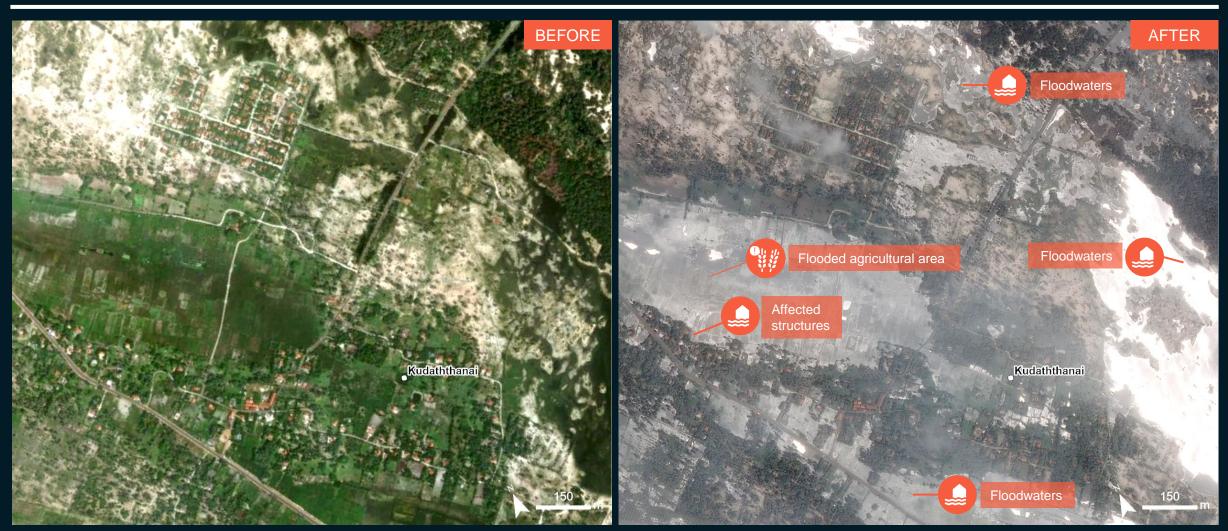
GeoEye-1/14 April 2019

Pléiades / 3 December 2024

AOI 6 : KUDATHTHANAI, JAFFNA DISTRICT, NORTHERN PROVINCE

Flooded agricultural area and structures



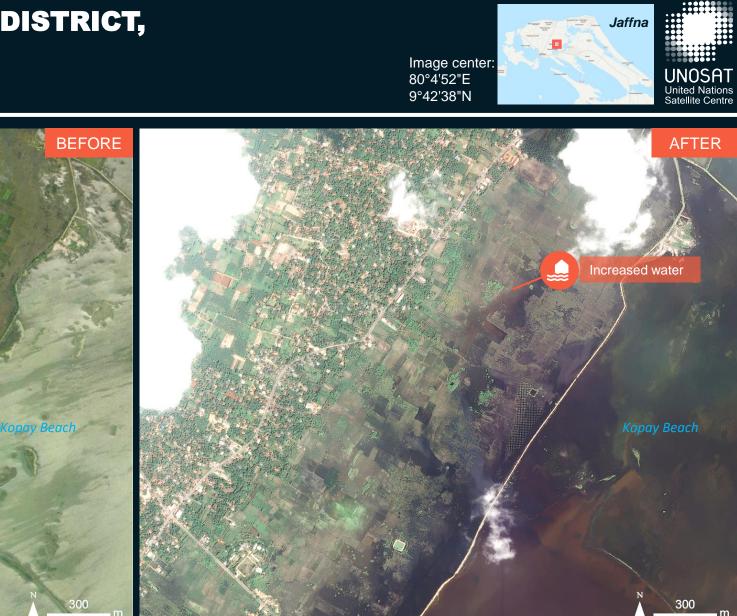


GeoEye-1/10 January 2023

Pléiades / 3 December 2024

AOI 7 : KOPAY BEACH, JAFFNA DISTRICT, NORTHERN PROVINCE

Increased water



GeoEye-1/10 January 2023

Pléiades / 4 December 2024

AOI 8 : JAFFNA DISTRICT, NORTHERN PROVINCE

No major flood observed





GeoEye-1/10 January 2023

Pléiades / 4 December 2024

SUMMARY OF FINDINGS

- UNOSAT United Nations Satellite Centre
- Widespread floodwaters have been observed in Jaffna District, Northern Province, as of 3 December 2024;
- Inundated agricultural areas have been reported in Jaffna District, Northern Province, as of 3 December 2024;
- Flooded structures and inundated roads have been observed in Jaffna District, Northern Province, as of 3 December 2024.

COPYRIGHTS & SOURCES



Data sources:

(1) Satellite Imagery (Post) : Pléiades
Imagery Date: 03 and 04 December 2024
Resolution : 50 cm
Copyright: Includes Pléiades material © CNES (2024), Distribution Airbus D&S
Source: Airbus D&S

(2) Satellite Imagery (Pre) : GeoEye-1 Imagery Date: 19 May 2023, 10 January 2023 Resolution : 50 cm Copyright: © 2023 Maxar Source: ESRI Basemap

(3) Satellite Imagery (Pre) : WorldView-2 Imagery Date: 24 January 2024 Resolution : 50 cm Copyright: © 2024 Maxar Source: ESRI Basemap

(4) Ancillary data

Administrative boundaries: Survey Department of Sri Lanka, contributed by UNOCHA (ROAP) via HDX

Populated place: OpenStreetMap Waterway: OpenStreetMap

Analysis: United Nations Satellite Centre (UNOSAT) Production: United Nations Satellite Centre (UNOSAT)

The boundaries and names shown, and the designations used on this map do not imply official endorsement or acceptance by the United Nations. The United Nations Satellite Centre - UNOSAT is not responsible for the misuse or misrepresentation of the map.



f @UNITAR.unosat in /UNOSAT



UNOSAT, United Nations Institute for Training and Research (UNITAR)7 bis, Avenue de la Paix, CH-1202 Geneva 2, Switzerland

T +41 22 917 4720 E unosat@unitar.org www.unosat.org